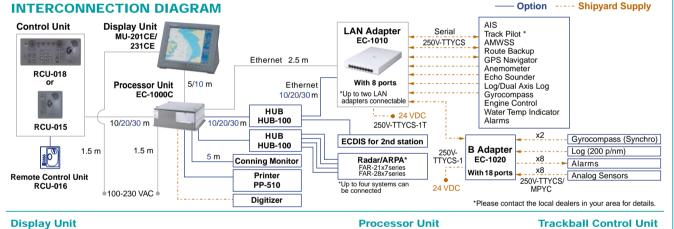
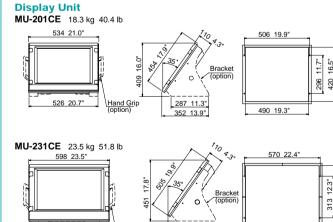
### **SPECIFICATIONS**

Standards Display Unit	IMO Resolution A.817(19), IEC 61174 ed2 FEA-2107: MU-201CE, 20.1" color LCD, SXGA (1280 x 1024 pixels) FEA-2807: MU-231CE, 23.1" color LCD, UXGA (1600 x 1200 pixels)	Power Supply           Display Unit:         100 - 230 VAC, 1 ø, 50/60 Hz           Processor Unit:         100 - 230 VAC, 1 ø, 50/60 Hz		
Operating System Useable Charts	Windows XP IHO/S-57 v.3 vector chart, ARCS raster chart, C-MAP CM93 ed3*	LAN Adapter: 24 VDC B Adapter: 24 VDC		
	*available in the near future	Environment (IEC 60945 test method)		
Presentation Modes	True/Relative Motion Noth-up, True/Relative Motion Course-up Relative Motion Head-up, Relative Motion Route-up	Temperature All Units: -15°C to +55°C		
Display of data		Equipment List		
Own ship :	Position, SOG, COG, Heading	Standard		
Route :	Planned route, Monitoring route	1. Display Unit FEA-2107: MU201CE, FEA-2807: MU-231CE 1 uni		
ARPA targets :	Range, Bearing, Speed, Course, CPA and TCPA	2. Control Head RCU-018 or		
Others :	EBL, VRM, Parallel index line, Cursor position, Navigation	Trackball Control Unit RCU-015 (Specify when ordering) 1 unit		
	and pilot data notebook	3. Processor Unit EC-1000C 1 uni		
Route/Waypoint	Route: more than 100 routes	4. LAN Adapter EC-1010 1 uni		
	Waypoints: 200 waypoints / route	5. Power Supply Cable for Processor Unit, 1.5 m 1 pc		
Voyage Calculation	The following data can be calculated	6. Power Supply Cable for Display Unit, 1.5 m 1 pc		
, ,	Range/Bearing to destination, TTG, ETA, Fuel consumption			
Route Navigation Monitoring	Off track, Waypoint, Arrival, Grounding, Depth	<ol> <li>DVI Cable between Display Unit and Processor Unit, 5 m 1 pc</li> <li>Cable between Control Unit and Processor Unit, 10 m 1 pc</li> </ol>		
Alarms	Off track, Channel limit, Waypoint approach, Depth	9. LAN Cable, 2 m 1 pc		
Other Functions	Night/day presentation colors, ARPA target display, Radar overlay,	10. Standard Spare Parts and Installation Materials		
	User chart function, Position optimization, MOB, Log book,	Option 1. LAN Adapter EC-1010		
	Pilot data function, Track control system (TCS)*			
	* Please contact the local dealers in your area for details.	2. B Adapter EC-1020 for equipment with analog interface		
nterface		3. Remote Control Unit RCU-016		
Input/output		4. Cable between Control Unit and		
AIS :	IEC 61162-2 (ABM, BBM)	Remote Control Unit 03S9610, 1.5/10/20/30 m		
Radar signal :	Ethernet 100 Base-TX or RAW Video	5. Hub HUB-100		
Input		6. Radar Overlay Kit for FAR-21x5 series and FAR-28x5 series		
Gyrocompass :	IEC 61162-1 (HDT) or Synchro	7. Video Card for Conning Display Unit		
SDME (Speed log) :	IEC 61162-1 (VBW) or Pulse type	8. Cable between Control Unit and Processor Unit, 20/30 m		
EPFS :	IEC 61162-1 (GLL, GGA, VTG, ZDA, DTM)	<ol> <li>9. DVI Cable between Display Unit and Processor Unit, 20/00 m</li> </ol>		
Echo Sounder :	IEC 61162-1 (DBT, DPT)	10. Armored LAN Cable OP03-186-10/20/30		
Anemometer :	IEC 61162-1 (MWV)	11. Printer PP-510		
Water temp Indicator :		12. USB-Parallel Printer Cable for PP-510		
Current Indicator :	IEC 61162-1 (VDR)	13. Hand Grip		
Output		14. Bracket		
Alarms :	Relay output	15. Connection Stand		
	Parallel	16. Pedestal slim/standard Type		





Hand Grip

590 23.2"

FURUNO U.S.A., INC.

Camas, Washington, U.S.A. Phone: +1 360-834-9300 Fax: +1 360-834-9400

FURUNO (UK) LIMITED

Denmead, Hampshire, U.K. Phone: +44 2392-230303

FURUNO FRANCE S.A.

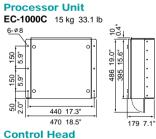
Bordeaux-Mérignac, France Phone: +33 5 56 13 48 00 Fax: +33 5 56 13 48 01

Fax: +44 2392-230101

287 11.3"

352 13.9"

FURUNO ESPAÑA S.A.



RCU-018 3.7 kg 8.2 lb

8<u>0</u>22220

398 15.7"

308 12.1"



RCU-015 2.4 kg 5.3 lb


RCU-016 2.4 kg 5.3 lb 110 4.3" 40


05015U Printed in Japan



TRADE MARK REGISTERED MARCA REGISTRADA SPECIFICATIONS SUBJECT TO CHANGE WITHOUT NOTICE









Fax: +81 (0)798 65-4200, 66-4622 URL: www.furuno.co.jp

Download from Www.Somanuals.com. All Manuals Search And Download.

Madrid, Spain Phone: +34 91-725-90-88 Fax: +34 91-725-98-97 Västra Frölunda, Sweden Phone: +46 31-7098940 Fax: +46 31-497093 FURUNO DANMARK AS FURUNO FINLAND OY Hvidovre, Denmark Phone: +45 36 77 45 00 Fax: +45 36 77 45 01 **FURUNO NORGE A/S** 

Espoo, Finland Phone: +358 9 4355 670 Fax: +358 9 4355 6710 FURUNO POLSKA Sp. Z o.o. Ålesund, Norway Phone: +47 70 102950 Fax: +47 70 127021 Gdynia, Poland Phone: +48 58 669 02 20 Fax: +48 58 669 02 21

554 21.8"

FURUNO SVERIGE AB

ത

136

4ø4

TRADE MARK REGISTERED MARCA REGISTRADA Obtain critical navigation information on a state-of-the-art ECDIS for safe and efficient travels

The FEA-2107 and FEA-2807 are FURUNO's new ECDIS (Electronic Chart Display and Information System), which have been designed to fully comply with the latest standards and resolutions set by IMO, IHO and IEC. The electronic chart is compatible with ENC (S57 Edition 3) charts, C-Map CM93 ed3\* and ARCS charts (RASTER CHARTS). Where the ENC chart is not available, the ARCS chart is used instead. Instant conversion is assured, as both chart databases are stored on the ECDIS memory.

State-of-the-art technology has been utilized for high-speed stress-free data processing of chart and navigational data, which are overlaid on the chart. The navigational data includes: AIS and ARPA targets as well as a variety of other navigation information such as position, course, and speed. In the presentation of chart data, faster chart drawing and swift switching for presentation on/off of navigational data can be performed. When planning the voyage route, this gives quick route profile calculation and voyage optimization and continuous monitoring of huge navigational data, user actions and performance of the system.

The FEA-2107/2807 can be interfaced with up to four sets of radar/ARPA FAR-21x7/28x7 by using of 100 Base-T Ethernet network. This allows high-speed data transfer and data sharing for navigational data within the network, which simplifies the system integration and the expandability of the system. The shared data can be accepted in both serial and analog format.

For the display units, the FEA-2107 uses a 20.1" SXGA LCD and the FEA-2807 uses a 23.1" UXGA LCD. These high-resolution units provide clear and sharp pictures for comfortable observation. The presentation colors can be selectable from five patterns according to the ambient conditions of the bridge area for optimal viewing around the clock. The ergonomically designed control panel consisting of a keyboard, the trackball, thumbwheel and mouse buttons facilitates intuitive and comfortable operation. FEA-2807: 23.1" LCD

# FEA-2107: 20.1" LCD



With optional mounting bracket and connection stand



With optional pedestal



### FEATURES of ECDIS

- The electronic chart can be overlaid with a variety of navigation data such as Radar echo images, ship's position, heading, speed and others to facilitate safe and efficient navigation.
- Compatible with ENC (S57 Edition 3) charts, ARCS charts and C-MAP CM93 ed3\* \*available in the near future
- Complies with the following IMO and IEC regulations:
- IMO A.817(19)
- IMO MSC.86(70) Annex 4
- IEC 61174 edition 2
- IMO A.694(17) • IEC 60945 edition 4
  - IEC 61162-2 edition 1
- ENC IHO S57 Edition 3
- Flexible expandability allows the ECDIS to be networked with radar/ARPA, positioning equipment, autopilot and others to consolidate the navigation system

• IMO MSC.64(67) Annex 5

Displays 200 AIS targets

• IEC 61162-1 edition 2

When connected to an optional AIS transponder, the FEA-2107/2807 can store up to 1,000 AIS targets information in its storage buffer, and displays up to 200 AIS targets within the userdefined range on the display. This provides operators with another solution for observation of other craft.



### Streamlined design

The color scheme of the optional pedestal is a stylish pearl white and gray. The streamline design fits perfectly in the modern bridge.



- Optional pedestal
- User-customizable chart drawing function
- Route planning applicable to both Mercator's sailing and great-circle sailing
- Track Control System when connected with autopilot (Option)
- Navigation data is shared within an Ethernet network

The 100 Base-T Ethernet is utilized to link this ECDIS with up to four sets of radar/ARPA FAR-21x7/28x7. This link gives high-speed navigational data sharing within the system and allows operators to choose either a single station system or a total Integrated Navigation System (INS).

## High-resolution color LCD

The use of 20.1"/23.1" high-resolution SXGA/UXGA LCDs provide crystal clear presentations of navigation information, such as marks, lines and waypoints. The LCDs also allows for installation where space is limited.

## Ergonomically designed control panel provides ease-of-use

The ergonomically designed control panel consists of a trackball, a thumbwheel and a keyboard. The logically arranged keyboard provides intuitive operation. Optionally, the compact control head only with a trackball and a thumbwheel is available for space-saving installation.





Palm control unit

### Navigation data for the past 12 hours can be recorded

(The data to be recorded includes: time, ship's position, GPS correction data, ship's heading, ship's speed)

## True Motion and Relative Motion modes are available





exible Ethernet network for future expandability

# Navigate safely and efficiently with the ECDIS route planning and monitoring



# **Radar overlay**

Radar echo image overlay is optionally available in the FEA-2107/2807. This function gives the exact match in scale and presentation of the chart and radar echo image. This greatly helps the operator's observation and enhances their accuracy.



Radar overlay dialog box Operators can have controls for adjustment of the radar image - gain, sea clutter, rain clutter, echo trail, interference rejector, echo stretch and noise rejector.

# **Conning display**

A variety of navigation information, which is input from up to sixteen onboard sensors, can be graphically displayed on thee screen. Up to eight sensors provide the analog data, and the other eight provide the serial data.




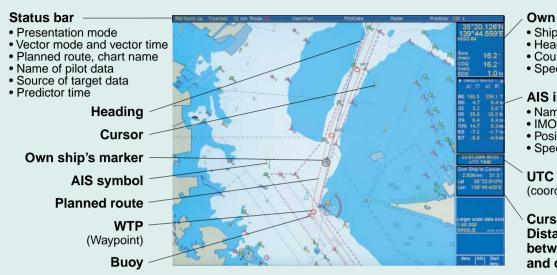
The information is displayed in six predefined place where the operators can arrange the layout.

Typically, information on the conning display is received from the following sensors:

<ul> <li>Position sensors</li> <li>Wind sensor</li> </ul>	<ul> <li>Rate of turn gyro</li> <li>Log/Dual-axis log</li> </ul>	
Gyro	Echo sounder	Thrusters

# **Day/night presentation**









# **Data display**

When the cursor is placed upon any mark on the electronic chart, related information about the object such as a buoy, lighthouse, sunken vessel, etc., will be shown in the data cell. Additionally, other navigational information including both own ship's navigational as well as other ship's information from ARPA can also be presented.



### Own ship's information

- Ship's position
- Heading
- Course over ground (COG)
  Speed over ground (SOG)

# **AIS** information

- Name
   IMO MMSI number
   Course
- Position Speed
- Course • TCPA
- Range


(coordinated universal time)

Cursor information, **Distance and bearing** between own ship and cursor



# **Route planning**

The operators can plan and determine the precise route with ease, while studying the chart data on the screen. A route can be altered in minute detail, and the changed route can be saved for later use.



# Antigrounding

This function informs the operator beforehand of shallow coastal water and other sea conditions that could contribute to the ship going aground.

The information about the sea areas is acquired from the electronic chart and ship's draft data is preset in own ship's information so that possible strand can be avoided. Free Manuals Download Website <u>http://myh66.com</u> <u>http://usermanuals.us</u> <u>http://www.somanuals.com</u> <u>http://www.4manuals.cc</u> <u>http://www.4manuals.cc</u> <u>http://www.4manuals.cc</u> <u>http://www.4manuals.com</u> <u>http://www.404manual.com</u> <u>http://www.luxmanual.com</u> <u>http://aubethermostatmanual.com</u> Golf course search by state

http://golfingnear.com Email search by domain

http://emailbydomain.com Auto manuals search

http://auto.somanuals.com TV manuals search

http://tv.somanuals.com